





## **Passed**

This search is issued for the property described as:

22 Market Street Chorley Chorley, PR7 2SE

Search reference:

**PV-SAMPLE** 

Date of issue:

1 May 2022

Report Compiled by:



Professional indemnity insurance £10 million

Data provided by:

The Highways Department, Lancashire County Council

# Contact Details

If you require any assistance please contact our customer service team at:

http://orders.planval.co.uk/helpdesk/

-or-

contact your reseller

website:

www.planval.co.uk

Planval Reference: 326000/447500



## **Professional Opinion**



### **Passed**

Grid Reference Planval Reference Address

358260,417637 SOL-326000-447500-0009 22 Market Street, Chorley, Chorley, PR7 2SE



Does the Property immediately abut a publicly maintainable highway, and is there any intervening land between the Property and the public highway?

From the information provided by the local authority, the Property appears to abut a publicly maintainable highway and there does not appear to be any intervening land between the Property and the public highway.



Are there any road improvements or widening schemes in the area or any road closure orders affecting roads around the property?

No schemes noted.



Are there any public footpaths on or over the property or near the property?

No footpaths noted on or within 200m of the Property.



Is there any information available regarding any future improvements or of developments (including bus stops) which may affect traffic flow around the land in question?

No improvement or development schemes noted on or within 200m of the Property



Has the Highways Authority provided a plan showing the extent of the highways and adopted road in relation to the Property?

Yes.

## Additional Notes and Disclaimer

Please note that no physical inspection of the property has been carried out in the preparation of this report. planvalopinion provides the expert opinion on this product based on information that has been provided by Third Party suppliers. Whilst planvalopinion makes reasonable efforts to accurately interpret the information, it is unable to ensure that the information provided is clearly represented, sourced from a reliable provider, accurate or up to date. planvalopinion shall not be liable for any omissions, misinterpretations or inaccuracies in any part where opinions are based on Third Party content. If you would like any further assistance regarding this report, please contact Planval on: 0845 544 2469, e-mail support@planval.com, address: PlanVal Limited, The Forge, Mulberry Green, Harlow, Essex, CM17 0ET.





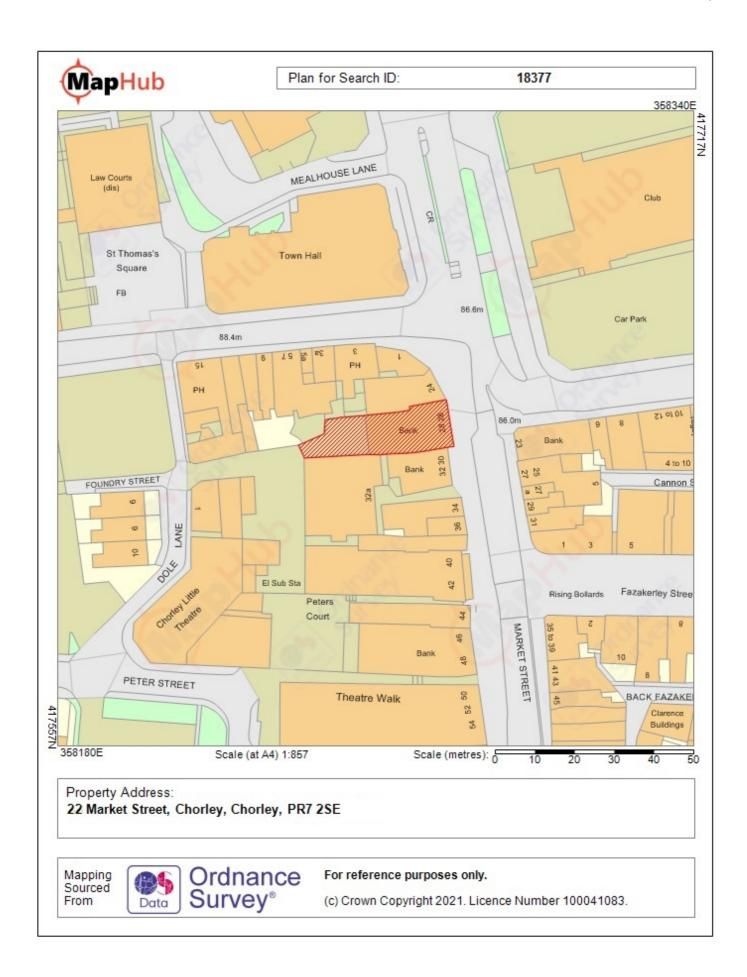


# **Data Requested**

- 1. Confirmation that the Property immediately abuts onto a publicly maintainable highway and there is no intervening land between the Property and the public highway (if there is, is it within the Property's ownership and what is its status?).
- 2. Are there any road improvements or widening schemes in the area or any road closure orders affecting roads around the property.
- 3. Can you confirm that there are no public footpaths on or over the property or nearby the Property and confirm the extent of such?
- 4. Is there any information available regarding any future improvements or of developments (including bus stops) which may affect traffic flow around the land in question?
- 5. A copy of your plan showing the extent of the highways and adopted roads in relation to the property and the plan submitted to you.

## **Plan Provided**





# **Highways Department Data Response**



www.lancashire.gov.uk



The Forge, Mulberry Green,

Harlow, Essex CM17 0ET

Phone: 01772 533632

Email: lhsbs@lancashire.gov.uk

Your ref: 326000/447500 Our ref: AL.21-0980 Date: 01/11/2021

Dear Sirs

#### Address: 22 Market Street, Chorley, Chorley, PR7 2SE

Thank you for your recent enquiry concerning the above property. I would respond as follows to the various questions asked:

- 1. I cannot confirm that the property immediately abuts the highway and that there is no intervening land. It is for an enquirer to satisfy themselves as to whether land abuts the highway; the authority is not able to confirm.
- I can confirm that there are no road improvements or widening schemes in the vicinity of the property.
  - Please find attached an extract from my records showing any traffic regulation orders or road closure orders affecting any road in and around the property.
- 3. The property as outlined on the attached plan is not crossed or abutted by any Public Rights of Way shown on the Definitive Map and Statement, nor is it affected by an outstanding application for a Definitive Map modification Order nor is there any confirmed legal order creating, diverting or stopping up any public right of way crossing or abutting the property.
- 4. I am not aware of any future improvements or developments that will affect the property. I advise you to also contact the planning department at the district council to see if any roads have been stopped up under the Planning Act.
- I have attached an extract from my records indicating the extent of the adoption coloured green.

I trust this is sufficient to your needs and would advise that an invoice will be sent separately.

Whilst the information provided is believed to be correct, based on the evidence currently available to the authority, the extent of the adopted highway can be evidenced from the various sources and our records are not a conclusive record of rights. The record of highway extent and the List of Streets can be amended if there is sufficient evidence of to support a different conclusion.

Please note it is for an enquirer to satisfy themselves as to whether land abuts the highway; the authority is not able to confirm.

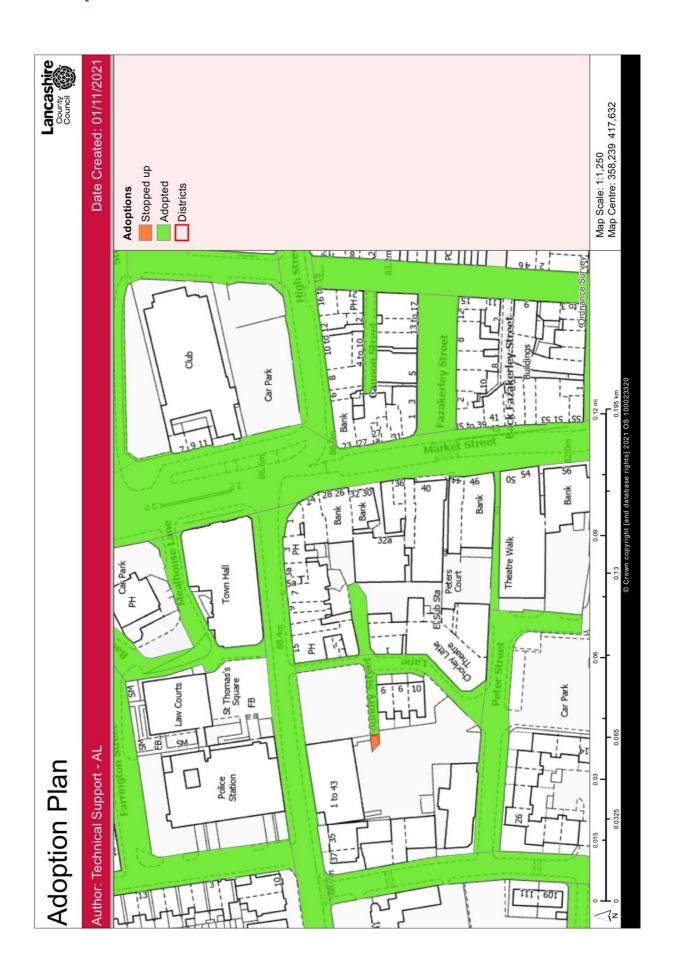
Yours faithfully Aaron Lawford

Lancashire Highways Services Lancashire County Council

Highways and Transport
Cuerden Way • Bamber Bridge • Preston • PR5 6BS

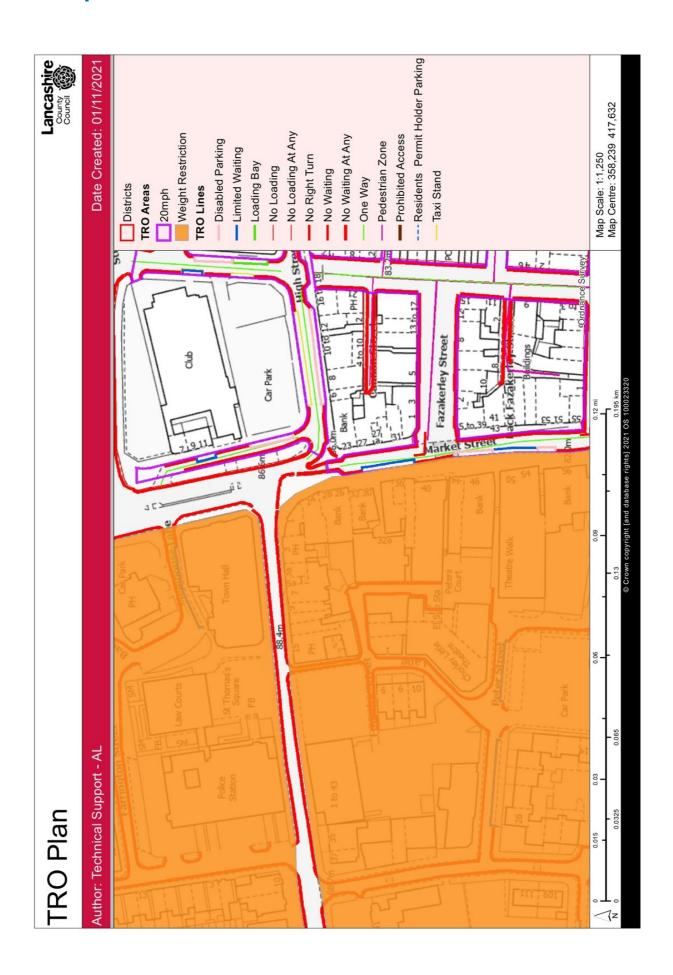
# **Highways Department Data Response**





# **Highways Department Data Response**





### **Terms and Conditions**



To see our full terms and conditions of use, please refer to the following page: http://orders.planval.co.uk/publications/terms.pdf

#### IMPORTANT CONSUMER PROTECTION INFORMATION

This search has been produced by Planval Limited, The Forge, Mulberry Green, Harlow, Essex, CM17 0ET. Tel: 0845 5442469. Email: info@planval.co.uk. Planval Limited is registered with The Property Ombudsman (TPO) scheme.

#### **COMPLAINTS**

If you have a query or complaint about your search, you should raise it directly with us using the contact details above, and if appropriate ask for any complaint to be considered under their formal internal complaints procedure.

If you are dissatisfied with our final response, or if we have exceeded the maximum response timescales, you may refer your complaint for consideration under The Property Ombudsman scheme (TPOs).

The Ombudsman can award compensation of up to £5,000 to you if he finds that you have suffered actual financial loss and/or aggravation, distress or inconvenience as a result of any failure to perform with due care.

#### **TPOs Contact Details**

The Property Ombudsman scheme Milford House 43-55 Milford Street Salisbury Wiltshire SP1 2BP

Tel: 01722 333306 Fax: 01722 332296

Email: admin@tpos.co.uk Website: https://www.tpos.co.uk/

#### **OUR COMPLAINTS PROCEDURE**

If you want to make a complaint, we will:

- acknowledge this within 5 working days of receipt;
- endeavour to provide a final response, in writing, within 20 working days of receipt;
- keep you informed by letter, telephone or e-mail, if we need more time;
- provide you with a final response in writing, at the latest, within 40 working days of receipt;
- liaise with anyone acting formally on your behalf.

Complaints should be sent to:

Glen Olley Operations Director Planval Limited The Forge Mulberry Green Harlow

Essex

CM17 0ET

Tel: 0845 5442469; Email: info@planval.co.uk

If you are not satisfied with our final response, or if we exceed the response timescales, you may refer the complaint to:

The Property Ombudsman scheme (TPOs), Tel: 01722 333306, Email: admin@tpos.co.uk

We will co-operate fully with the Ombudsman during an investigation and comply with their final decision.