Report Details

Report ID 94066

Date 25/11/2020

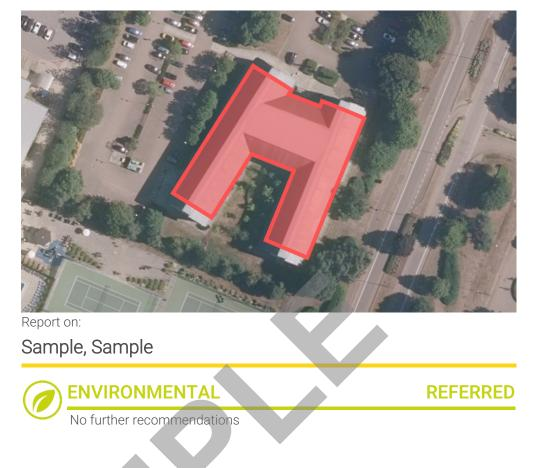
Grid Reference E: 123456 | **N:** 123456

> **Report Reference** Sample

Requested By Sample



FCI Commercial



Assessed by:



If you require assistance, please contact your Search Provider or alternatively contact FCI directly with your Report ID.

WIN

① 01732 755 180

- ⊠ info@futureclimateinfo.com
- * www.futureclimateinfo.com

Regulated by RICS

GROUND STABILITY

No further recommendations

Consideration(s): 3.05 Consult Surveyor

FLOOD



ENERGY & INFRASTRUCTURE

Consideration(s):

TEMA Transforming the world to sustainability

4.18 Power Stations







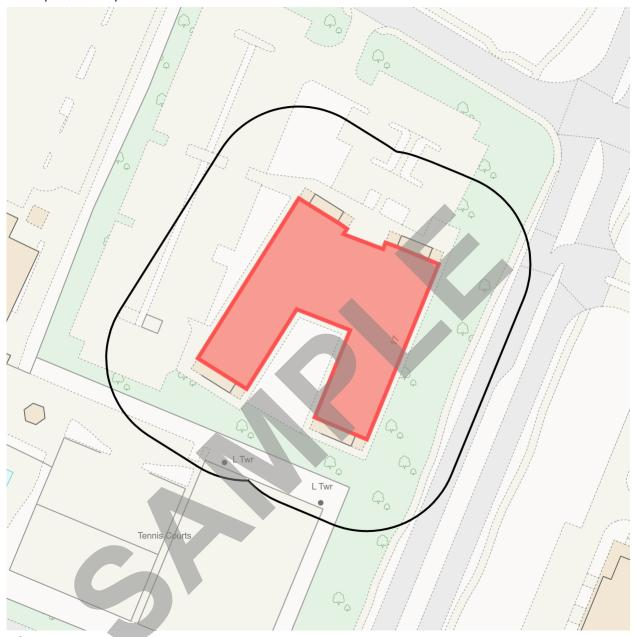


PASS

PASS

PASS





② 25m scales

Air Quality Index

EARTH SENSE Some Polluted Areas (See section 1.27 for more information)

References: Sample Id: 94066

.



1.01 Professional Opinion | Further Guidance

The way in which land and property is used can have a material impact on third party land and property. The nature of the existing use can give rise to regulatory action if compliance with current environmental regulations is not adhered to and any current use that the property is put to should take into account the sensitivity of the environmental setting. If there is any data identifying sensitive receptors, which may have a significantly increased sensitivity to contamination, these will be highlighted within the report.

In any case, it should also be confirmed that any conditions associated with planning permissions have been signed off by the Local Planning Authority and that there are no residual issues from a building control point of view.

To purchase Contaminated Land Insurance, please visit CLS at www.clsl.co.uk, call 01732 753 910 or purchase via your reseller. More details on this policy are available at http://futureclimateinfo.com/howwecan-help/residential/contaminated-land-insurances/

It should be noted that if any development of the property is considered, a professional inspection and Phase 1 Environmental Survey (Environmental Screening) should be undertaken as part of any Conceptual Site Model to comply with the National Planning Policy Framework. The local Planning Authority may also identify the phased investigation process as a condition of planning approval.

1.02 Official Contaminated Land | Register Entries & Notices



PASS

Tonbridge and Malling District (B) Council data indicates that the property is not within 25 metres of an area of land that has been designated Contaminated Land under Part 2A of the Environmental Protection Act 1990.

1.20 Past Industrial Land Uses

REFERRED

In the Professional Opinion of the FCI Risk Team the property is not on or within 25 metres of any former industrial land uses depicted on historic Ordnance Survey maps from which the level of environmental risk is likely to result in the land beneath the property being determined Contaminated Land within the meaning of Part 2A of the Environmental Act 1990.

1.23 Radon Gas



PASS

Data provided by the British Geological Survey (BGS) indicates that the property is not in a Radon Affected Area.

This is because the property is in a Lower probability radon area (less than 1% of homes are estimated to be at or above the Action Level of 200 Bg m-3), therefore no protective measures are required.

1.26 Air Quality Management Area

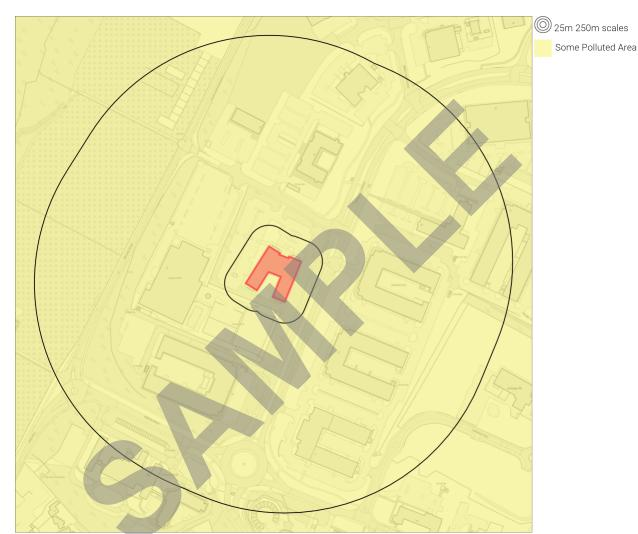
NOTE

Although information on air quality is not included within the Environmental risk assessment in this report we are able to provide information from DEFRA.

Request by: Sample	References: Sample Id: 94066	Date: 25/11/2020
		• • • • • • • • • • • • • • • • • • • •
Tel: 01732 755 180 Email: info@futureclimateinfo.com Web: www.futureclimateinfo.com		3 of 17

Data provided by DEFRA indicates that the property is not in or within 100 metres of an Air Quality Management Area (AQMA). An AQMA is declared where the air pollutants occur above EU and Government targets, and where the council is required to create and follow an Air Quality Action Plan (AQAP) to improve air quality.

Please note that though this property is not within an Air Quality Management Area, this does not necessarily guarantee good air quality. For more information on air quality please visit https://uk-air.defra.gov.uk/air-pollution/.



1.27 Air Quality Index

NOTE

The MappAir® air quality dataset provided by Earthsense includes information on Nitrogen Dioxide (NO2) and Particulate Matter (PM2.5) from vehicle emissions and indications from other sources. The model gives an indication of annual mean pollution for 2016 at a resolution of 100 metres.

The data indicates that the property is in an area with a rating of 2 or Some Polluted Areas. A rating of 2 means there is a moderate chance of pollution levels exceeding healthy levels, particularly in poor weather conditions. There is a fair chance of higher pollutant concentrations around major roads.

For further information on air quality go to https://uk-air.defra.gov.uk/

1.29 Checked Datasets



DATASETS

The dataset categories analysed in this section are listed below. For more information, please visit our website.

Request by: Sample	References: Sample Id: 94066	Date: 25/11/2020
• • • • • • • • • • • • • • • • • • • •		• • • • • • • • • • • • • • • • • • • •
Tel: 01732 755 180 Email: info@future	climateinfo.com Web: www.futureclimateinfo.com	4 of 17

Official Contaminated Land | Register Entries & Notices

Potentially Contaminative Current Land Uses Electrical Infrastructure | Overhead Power Lines Electrical Infrastructure | Substations

Environmental Permits | Closed Mining Waste Facilities

Environmental Permits | Industrial Sites

Fuel / Petrol Stations

Landfill | Historic

- Past Industrial Land Uses
- Potentially Infilled Land

Surface Dangers or Hazards | COMAH Sites

Artificial Ground

Electrical Infrastructure | Electricity Pylons Electrical Infrastructure | Power Cables and Lines Discharge Consents

Environmental Permits | End of Life Vehicles

Environmental Permits | Waste Sites Landfill | Current OFCOM Mast Site Clearance Locations Pollution Incidents Radon Gas Water Abstractions

Request by: Sample

Tel: 01732 755 180 | Email: info@futureclimateinfo.com | Web: www.futureclimateinfo.com



2.01 River and Sea Flood Risk



PASS

Data provided by the Environment Agency indicates no risk of flooding from River or Sea within 25 metres metres of the property.

2.02 Surface Water Flood Risk

Data provided by JBA Risk Management Ltd (JBA) indicates that there is no risk of Surface Water flooding within 5 metres of the property. Surface water flooding occurs when heavy rainfall overwhelms the drainage capacity of an area. In these instances, the rainwater does not drain away through the normal drainage systems or soak into the ground, but lies on or flows over the ground instead.

2.03 Groundwater Flooding



Data provided by JBA indicates that the property has negligible risk from groundwater flooding.

2.04 Surface Water Features



The Ordnance Survey Map indicates that the property is not located within 250 metres of a body of surface water, such as a stream, river, canal, reservoir, lake or pond.

2.05 JBA Floodability Rating



The JBA Floodability Rating at this location is Clear. Clear indicates that the likelihood of flooding is very low.

JBA Floodability data is derived from their high resolution UK flood hazard maps which are used by most insurers when assessing flood risk. Where a higher rating is indicated further investigation into flood risk is usually advisable.

Please always check that your Buildings Insurance policy covers Flood Damage, as the terms of any commercial mortgage or loan (as appropriate) may require all risks to be covered to meet the lender's terms, furthermore if the property is leasehold the landlord may also require that all perils cover is put in place as a requirement of any lease.

2.06 Historic Flooding



Data provided by the Environment Agency indicates that the property is not in or within 250 metres of an area that has flooded in the past. This includes all types of flooding, including Groundwater. However, we would always recommend asking the vendor to confirm whether or not they are aware of any previous flooding at the property.

Please see the previous sections for the Flood Risk as of the date of this report.

2.07 Flood Storage

Request by: Sample	References: Sample Id: 94066	Date: 25/11/2020
Tel: 01732 755 180 Email: info@futureclimateinfo.com	Web: www.futureclimateinfo.com	6 of 17



PASS

Data provided by the Environment Agency indicates that the property is not located within 25 metres of a Flood Storage Area (land designed and operated to store flood water).

2.08 Dam Break

PASS

Data provided by JBA identifies areas of England and Wales that are most likely to suffer damage to property following the sudden and catastrophic failure of a large reservoir embankment or dam. This is a worst case scenario, it's unlikely that any actual flood would be this large. The flooding is predicted using advanced modelling techniques to ascertain if a property or site is potentially at risk in such an event.

This property is not located in the potential path which water would follow if a reservoir dam or embankment was to fail.

2.09 Sewer Flooding

NOTE

Please note that information on Sewer Flooding is not included in the flood risk assessment in this report. This information is held by the water company responsible for the public sewer network. Sewer flooding happens for a number of reasons but is most likely to occur during storms, when large volumes of rainwater enter the sewers and sewage escapes from a manhole or a drain, or by backing up through toilets, baths and sinks. Sewer flooding can also occur when pipes become blocked.

2.10 Checked Datasets

DATASETS

The dataset categories analysed in this section are listed below. For more information, please visit our website.

River and Sea Flood Risk Groundwater Flooding JBA Floodability Rating Flood Storage

Tel: 01732 755 180 | Email: info@futureclimateinfo.com | Web: www.futureclimateinfo.com

Surface Water Flood Risk Surface Water Features Historic Flooding Dam Break



3.01 Professional Advice

For professional advice and guidance relating to the impact of any ground stability issues on your property please contact a Chartered Building Surveyor.

3.02 Subsidence Risk Rating

PASS

The Subsidence Risk Rating produced by Property Assure based on subsidence damage insurance claims is **Low**, with a risk exposure equal to or below the insurance subsidence incidence rate for England and Wales. This correlates to a rate of 1 or fewer incidents in every 1000 residencies.

The Subsidence Risk Rating assesses the risk of subsidence caused by soil shrinkage. Soil Shrinkage accounts for over 75% of all insurance subsidence incidents in England and Wales and the two main causes are clay shrinkage triggered by vegetation (60% of cases) or leaking drainage (15% of cases) washing away fine particles in the soil or softening the soil.

3.05 Geohazards | Running Sand

PASS (WITH CONSIDERATIONS)

The British Geological Survey indicates that the property is within 50 metres of an area where sand can be fluidised by water and 'run', with the potential to remove support from overlying buildings and cause subsidence damage.

<u>CONSIDERATIONS</u>: Normal maintenance to avoid leakage of water-bearing services or water bodies (ponds, swimming pools) should prevent any problems related to running sands.

If planning development of the site concentrated water inputs should be avoided. It would be prudent to consider the possibility of running sand into trenches of excavations.

3.13 Mining | Mining Hazards (Non-Coal)



PASS

The British Geological Survey indicates that the property is located within 50 metres of an area where sporadic underground mining of restricted extent may have occurred. potential for difficult ground conditions are unlikely and localised and are at a level where they need not be considered.

The Presence of past underground mining is not known to have occurred. Areas are categorized on the basis that the rock type present are known to have been worked in other areas. Areas therefore have the potential for underground mining but there is little or not evidence of mining activity. It should be noted, however, that there is always the possibility of the existence of other sub-surface excavations, such as wells, cess pits, follies, air raid shelters/bunkers and other military structures etc. that could affect surface ground stability but which are outside the scope of this dataset.

3.16 Natural Cavities



The British Geological Survey indicates that the property is within 50 metres of an area where soluble rocks are either not thought to be present within the ground, or not prone to dissolution. Dissolution features are unlikely to be present.

3.17 Checked Datasets



The dataset categories analysed in this section are listed below. For more information, please visit our website.

Subsidence Risk Rating Geohazards | Compressible Ground Geohazards | Shrink-Swell Landslips/slides | Slope Instability Mining | Cheshire Brine Compensation Area Mining | Mining Cavities (Non-Coal) Modified Ground | Artificial Ground Natural Cavities Geohazards | Collapsible Deposits Geohazards | Running Sand Landslips/slides | Mass Movement Mining | Britpits Mining | Coal Mining Mining | Mining Hazards (Non-Coal) Modified Ground | Historical Analysis

Request by: Sample



The Property is located on or within 25 metres of an area where applications for Petroleum Exploration and Development Licences (PEDL) were invited during the 14th onshore licencing round (July-October 2014). However, according to data provided by the Department for Business, Energy & Industrial Strategy (BEIS) the property is not on or within 100 metres of an area that was subsequently issued a licence for such activity (including shale gas extraction, or 'fracking').

Please bear in mind that areas such as this where applications were invited are very large and non-specific, with almost half of the country included in the 14th round.

This area being open to applications, but lacking an issued licence, indicates that either no applications for licences were submitted, or that any applications made by energy companies were unsuccessful. As a result, currently it should not be feasible for Oil or Gas exploration to occur on, adjacent or within the immediate vicinity of the property.

As stated above, PEDLs can cover extremely large areas. Additionally, the presence of a PEDL on its own does not necessarily suggest that any operational activity (such as drilling) has/will occur, as numerous other permissions and consents must first be obtained. As such, we do not report the presence of PEDLs beyond the immediate vicinity (beyond 100m / >100m) of the property to avoid consistently capturing information which is unlikely to impact the Property. However, if PEDLs have been issued on neighbouring or nearby application areas, and the subsequent permissions/consents have been obtained to make a drilling/well site operational at a specific location within 5km, these current or former active sites will appear further down in the 'Oil and Gas | Current and Historic Sites' section of this report.

Additionally, please note that although PEDLs included the potential for energy production by fracking, the English and Welsh governments currently prohibit this activity on the basis of Scientific evidence presented by the Oil and Gas Authority (OGA) on the potential seismic impacts or tremors it may cause.

4.18 Power Stations

PASS (WITH CONSIDERATIONS)

Data provided by the Department for Business, Energy & Industrial Strategy (BEIS), indicates that the property is within 3000 metres of an active power station.

Any infrastructure project has the potential to create blight caused by the uncertainty as to the project outcomes and this can affect the ability to buy and sell property in the affected areas. If any related data is available it will appear below.

Site Name	Company	Address	Technology	Distance	Source
Blaise Farm (Farm AD)	New Earth Solutions	Blaise Farm Quarry Kings Hill West Malling Kent ME19 4PN	Anaerobic Digestion	1002 m	BEIS
Offham Landfill Site Phase II	ARC Ltd (Greenways Landfill)/ Waste Recycling Group plc	Land to Rear of White Ladies Teston Road, Offham, West Malling, Kent	Landfill Gas	2969 m	BEIS

<u>CONSIDERATIONS</u>: Electrical Infrastructure can emit Electric and Magnetic Fields (EMFs). For any concerns about electromagnetic fields exposure further advice is available from Public Health England, www.gov.uk/government/collections/electromagnetic-fields or from www.emfs.info.

4.23 Checked Datasets



DATASETS

The dataset categories analysed in this section are listed below. For more information, please visit our website.

Carbon Capture & Storage Electrical Infrastructure | Overhead Power Lines Electrical Infrastructure | Substations Hydropower | Potential Major Energy Infrastructure | Gas Site

Major Infrastructure Projects | HS2

Oil and Gas | Licensed Areas (inc. Shale Gas) Oil and Gas | Underground Coal Gasification Power Stations | Nuclear Power Solar Farms Electrical Infrastructure | Electricity Pylons Electrical Infrastructure | Power Cables and Lines Hydropower | Existing Major Energy Infrastructure | Gas Pipe Major Infrastructure Projects | Crossrail Major Infrastructure Projects | Thames Tideway Tunnel Oil and Gas | Current and Historic Sites Power Stations Railways Wind Farms

Request by: Sample



5.01 Aquifer Designation



PASS

Data provided by the British Geological Survey (BGS) indicates that the property is located within 25 metres of an area where the aguifer designation at the property location is "Principal Aguifer". Layers of rock or drift deposits that have high intergranular and / or fracture permeability meaning they usually provide a high level of water storage. They may support water supply and/or river base flow on a strategic scale. In most cases, principal aquifers are aquifers previously designated as major aquifer.

5.02 Bedrock Geology

PASS

Data provided by the British Geological Survey (BGS) indicates that the property is located within 25 metres of an area where the Bedrock Geology is sandstone and [subequal/subordinate] limestone, interbedded.

5.03 Ecological Features

PASS (WITH CONSIDERATIONS)

We have analysed data about the ecological setting of this property and these features may present themselves as receptors of contamination should this be present from historic or current land uses. The property is on or within 25 metres of the following classifications:

Feature	Source	Distance
Agricultural Land: Grade 2	Natural England	0 m
National Character Area: Wealden Greensand	Natural England	0 m
Natural Area: Wealden Greensand	Natural England	0 m

Regardless of whether or not the property has historically been subject to a contaminative use any current use that the property is put to should reflect the sensitivities of this designation.

The way in which land and property is used can have a material impact on third party land and property. The nature of the existing use can give rise to regulatory action if compliance with current environmental regulations is not adhered to.

CONSIDERATIONS: If redevelopment of the property is being considered compliance with the National Planning Policy Framework will be required. This would require the production of a conceptual site model and intrusive investigation cannot be ruled out. A Chartered Environmental Surveyor or appropriate consultant should be appointed to produce the conceptual site model.

5.04 Geological Permeability



PASS

Data provided by the British Geological Survey (BGS) indicates that the property is located within 25 metres of an area where the predominant permeability flow type is Mixed. The minimum permeability index is High and the maximum permeability index is High.

5.05 Groundwater Vulnerability

PASS (WITH CONSIDERATIONS)

Data provided by the Environment Agency indicates that the property is located within 25 metres of an area where groundwater resources may be vulnerable from activities carried out on the surface. The

Request by: Sample	References: Sample Id: 94066	Date: 25/11/2020
		• • • • • • • • • • • • • • • • • • • •
Tel: 01732 755 180 Email: info@futureclimateinfo.com Web: www.futureclimateinfo.com 12 of 17		

Groundwater has been assigned as having highly permeable groundwater with intermediate leaching potential.

Groundwater resources may be vulnerable from activities carried out on the surface of the land. Other information, such as depth of groundwater and thickness and type of overlying cover will always be required for a site-specific assessment.

<u>CONSIDERATIONS</u>: If redevelopment of the property is being considered compliance with the National Planning Policy Framework will be required. This would require the production of a conceptual site model and intrusive investigation cannot be ruled out. A Chartered Environmental Surveyor or appropriate consultant should be appointed to produce the conceptual site model.

5.07 Superficial Deposits

Data provided by the British Geological Survey (BGS) indicates that the property is located within 25 metres of an area where the Superficial Deposits is/are clay, silt, sand and gravel.

5.08 Checked Datasets



DATASETS

The dataset categories analysed in this section are listed below. For more information, please visit our website.

Aquifer Designation

Ecological Features

Groundwater Vulnerability

Superficial Deposits

Bedrock Geology Geological Permeability Source Protection Zones

Tel: 01732 755 180 | Email: info@futureclimateinfo.com | Web: www.futureclimateinfo.com



6.01 Report Notes

METHODOLOGY

The FCI Commercial report is designed for commercial conveyancing transactions (purchase, sale or renewal of a lease), where redevelopment or a change of use is not proposed. This report provides a desktop risk assessment of contaminated land liabilities (Liabilities) under the Contaminated Land Regime. The assessment is carried out on 'a Property' which is defined as the area of land and buildings specified by the customer.

The assessment is based upon the principle of determining the presence of a plausible contaminantpathway-receptor relationship (a contaminant linkage) as outlined by the Environment Agency's Land contamination risk management web pages at <u>https://www.gov.uk/government/publications/landcontamination-risk-management-lcrm</u>. If all three are identified, then there must also be evidence of significant harm occurring, a significant possibility of significant harm or significant pollution or the possibility of significant pollution to Controlled Waters.

In our reports, **FURTHER ACTION** is only recommended when it is likely that the Local Authority could take action under the Contaminated Land Regime to enforce remediation of a Property. This will normally relate to Defra Category 1 or 2 sites. If no issues are identified, then the report will **PASS**.

If no issues have been identified which might result in regulatory action under the Contaminated Land Regime, but there are other material issues which the customer may wish to consider the report will **PASS** (with Considerations).

If a report has a **FURTHER ACTION** or a **PASS (with considerations)** then recommendations are made to help resolve the issues identified. Some issues such as air quality are there for information only and in these situations this data is not assessed.

This report is a desk study risk assessment, and no site or ground inspection or physical investigation has been carried out. The impacts of the risks addressed in this report are normally measured in terms of quiet enjoyment, saleability, mortgageability, and the value of the property; the risk assessment in this report is provided by FCI who are regulated by RICS.

6.02 Contaminated Land

METHODOLOGY

The contaminated land risk assessment used in this report takes account of statutory Contaminated Land as well as information on the various land uses or processes which may have the potential to create Contaminated Land. These include, for example, relevant former industrial land uses shown on historical maps, current industrial land uses, and relevant industrial processes. Risks such as waste sites, licensed discharge consents, radioactive substances, pollution prevention and control licences, explosives, and dangerous substance inventory, Control of Major Accidents and Hazards (COMAH), and Notification of Installations Handling Hazardous Substances (NIHHS), and Planning Hazardous Substance sites are all very highly regulated and as such are excluded from the Contaminated Land risk assessment. Such features at or nearby the property are features that may be considered in the survey or valuation.

6.03 Flood Insurance

METHODOLOGY

The answers given on the availability of flood insurance reflect the flood re - insurance scheme, known as Flood Re, which was launched 1st April 2016. Flood Re has been set up to help those households who live in a flood risk area find affordable home insurance. Flood Re should make no difference to purchasing home insurance, whether that's through a price comparison site, directly from an insurer or through a broker. There is no need to contact Flood Re directly. Flood Re is intended to give peace of mind that, even after a flood claim, flood insurance should still be available with affordable premiums and excesses. Not every residential property is eligible to benefit from Flood Re, for full information about the scheme, including eligibility, see http://www.floodre.co.uk/.

An overall 'JBA Floodability Rating' is given in this report based solely on JBA Floodability data. This shows the combined flood hazard, in 5 metre grid cells, from multiple sources i.e. river, sea and surface water flooding. Over 85% of insurers use JBA data when assessing flood risk. The JBA Floodability Rating is represented by colour indicators (black, red, amber, green or clear). For locations rating Black 1 (High) and

Request by: Sample	References: Sample Id: 94066	Date: 25/11/2020
Tel: 01732 755 180 Email: info@futureclimateinfo.con	Web: www.futureclimateinfo.com	14 of 17

Black 2 (Very High) there is more likely to be a correlation between JBA Floodability and a residential property being included within Flood Re by a participating insurer. These indicators however provide no assurance or guarantee that insurance / insurance covering flood risk will or will not be available, no reliance should be placed upon the colour indicators, and appropriate additional enquiries should be made as to the actual availability (or not) of insurance / insurance covering flood risk. Every insurance application is unique, so other perils, risks or a previous claims history may mean that insurance is not available in any event.

Future Climate Info has partnered with HomeProtect to deliver home insurance for residential properties in areas considered to be at risk of flooding. HomeProtect policies are underwritten by AXA Insurance plc. Get an immediate, online quote at http://www.homeprotect.co.uk/floodcover.

6.04 Flood Risk and Impact on Value

METHODOLOGY

The flood risk assessment in this report is based on the best available historic, river, sea, and surface water flooding data. This includes data supplied by the Environment Agency and JBA. A flood risk assessment using these data sources, however, should not be regarded as definitive. Because the flood risk assessment is based on theoretical risk models, there is always the possibility that exceptional weather conditions and/or failure of flood defences can cause flooding that was not anticipated. No site visit has taken place.

The Professional Opinion on flood risk given in this report is based on a flood risk assessment of River, Sea and Surface Water flooding, using Environment Agency and JBA data. If there is a history of flooding it is reported but it is not included in the flood risk assessment because circumstances can change, for example the provision of flood defences, causing the flood conditions to be different today. Susceptibility to groundwater flooding is reported but is also not included in the flood risk assessment; this is because the data identifies geological conditions which could enable groundwater flooding to occur, but does not model the risk of such an occurrence.

RICS advises that flood risk does reduce the value of a property, compared with a similar property without such a risk. This depends on the particular circumstances of the property, any history of flooding, and the provision of flood defences. For some 'at risk' property, for example, the reduction in value may be offset by an increase due to the property's amenity value close to a river, stream or coast.

6.05 Flood Planning, Flood Warning and Reporting, and Flood Resistance and

Resilience Measures

METHODOLOGY

Detailed advice on flooding and resistance and resilience measures, flood risk planning and costs, and flood warning and reporting systems, is available from the following websites:

Government: https://www.gov.uk/prepare-for-a-flood/find-out-if-youre-at-risk Insurance Industry: https://www.abi.org.uk/Insurance-and-savings/Topics-and-issues/Flooding RICS: www.rics.org/uk/knowledge/consumer-guides/guide-to-flooding

6.06 Limitations

METHODOLOGY

FCI reports have been designed to satisfy standard environmental due-diligence enquiries, as recommended by the Law Society's contaminated land warning card. It is a 'remote' investigation and reviews only information provided by the client and from the databases of publicly available information that have been chosen to enable a desk based environmental assessment of the Site. The Report does not include a site investigation, nor does FCI make specific information requests of the regulatory authorities for any relevant information they may hold. Therefore, we cannot guarantee that all land uses or factors of concern will have been identified by the Report. The information in the Data Section of the Report is derived from a number of statutory and non-statutory sources. While every effort is made to ensure accuracy, FCI cannot guarantee the accuracy or completeness of such information or data. FCI will not accept responsibility for inaccurate data provided by external data providers. For further information regarding the datasets reviewed within our assessment, please contact one of our technical team on 01732 755180.

6.07 Standard

T&Cs, QUERIES & COMPLAINTS

This report is supplied by Future Climate Info Limited subject to Terms and Conditions of Business, available at http://futureclimateinfo.com/fci-terms-and-conditions-v010920/. In the event of product and

15 of 17

content queries please contact admin@futureclimateinfo.com. Our formal complaints procedure can be found at http://www.futureclimateinfo.com/complaints

6.08 Search Code

CONSUMER INFORMATION

IMPORTANT CONSUMER PROTECTION INFORMATION

This search has been produced by Future Climate Info Ltd, 17 Kings Hill Avenue, Kings Hill, West Malling, Kent, ME19 4UA, Telephone 01732 755 180, Email: info@futureclimateinfo.com, which is registered with the Property Codes Compliance Board (PCCB) as a subscriber to the Search Code. The PCCB independently monitors how registered search firms maintain compliance with the Code.

The Search Code:

- Provides protection for homebuyers, sellers, estate agents, conveyancers and mortgage lenders who rely on the information included in property search reports undertaken by subscribers on residential and commercial property within the United Kingdom.
- Sets out minimum standards which firms compiling and selling search reports have to meet.
- Promotes the best practice and quality standards within the industry for the benefit of consumers and property professionals.
- Enables consumers and property professionals to have confidence in firms which subscribe to the code, their products and services.

By giving you this information, the search firm is confirming that they keep to the principles of the Code. This provides important protection for you.

The Code's core principles

Firms which subscribe to the Search Code will:

- display the Search Code logo prominently on their search reports.
- act with integrity and carry out work with due skill, care and diligence
- at all times maintain adequate and appropriate insurance to protect consumers
- · conduct business in an honest, fair and professional manner
- handle complaints speedily and fairly
- ensure that products and services comply with industry registration rules and standards and relevant
 laws
- monitor their compliance with the Code

Complaints

If you have a query or complaint about your search, you should raise it directly with the search firm, and if appropriate ask for any complaint to be considered under their formal internal complaints procedure. If you remain dissatisfied with the firm's final response, after your complaint has been formally considered, or if the firm has exceeded the response timescales, you may refer your complaint for consideration under The Property Ombudsman scheme (TPOs). The Ombudsman can award compensation of up to £5,000 to you if the Ombudsman finds that you have suffered actual financial loss and/or aggravation, distress or inconvenience as a result of your search provider failing to keep to the Code.

Please note that all queries or complaints regarding your search should be directed to your search provider in the first instance, not to TPOs or to the PCCB.

TPOs Contact Details:

The Property Ombudsman scheme, Milford House, 43-55 Milford Street, Salisbury, Wiltshire SP1 2BP Tel: 01722 333306, Fax: 01722 332296, Email: admin@tpos.co.uk, Web: https://www.tpos.co.uk/ You can get more information about the PCCB from www.propertycodes.org.uk

PLEASE ASK YOUR SEARCH PROVIDER IF YOU WOULD LIKE A COPY OF THE SEARCH CODE

6.09 Report Licensing

METHODOLOGY

© Crown copyright and database rights 2015 Ordnance Survey 0100056489





Local Authority : Tonbridge and Malling Borough Council

Tel:	01732 844 522
Visit:	http://www.tmbc.gov.uk/

Environment Agency | I North Lutra House, Dodd Way, Off Seedlee Road, Bamber Bridge, Preston. PR5 8BX

Tel:	08708 506 506
Visit:	www.environment-agency.gov.uk
Email:	enquiries@environment-agency.gov.uk

JBA Risk Management Ltd | 1 Broughton Park, Old Lane North, Broughton, Skipton, North Yorkshire. BD23 3FD

Tel: 01756 799919

Public Health England | Wellington House, 133-155 Waterloo Road, London. SE1 8UG

Tel:	020 7654 8000
Visit:	https://www.gov.uk/government/organisations/public-health-england
Email:	enquiries@phe.gov.uk

The Coal Authority Property Search Services J 200 Lichfield Lane, Berry Hill, Mansfield, Nottinghamshire.

NG18 4RG

Tel:	0845 762 6848
Visit:	www.groundstability.com
Email:	groundstability@coal.gov.ukss

The British Geological Survey | Environmental Research Centre, Keyworth, Nottingham, NG12 5GG

Tel:	0115 936 3143
Visit:	http://www.bgs.ac.uk/
Email:	enquiries@bgs.ac.uk

Ordnance Survey | Customer Services Ordnance Survey Adanac Drive Southampton SO16 0AS

 Tel:
 08456 05 05 05

 Visit:
 www.ordnancesurvey.co.uk/

Department for Business, Energy & Industrial Strategy | 1 Victoria Street London SW1H 0ET

Tel:	020 7215 5000
Email:	enquiries@beis.gov.uk